

### 2024 DEMOGRAPHICS

3 Mile | 5 Miles | 10 Miles



**Population** 

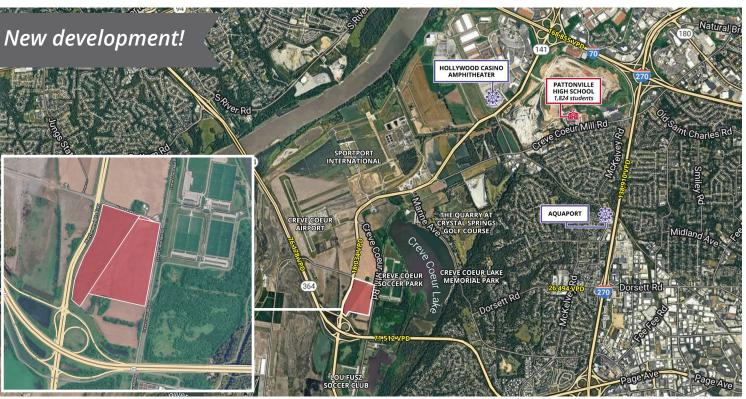
40,503 | 148,925 | 579,679



**Daytime Population** 32,377 | 175,816 | 591,409

\$

Median Household Income \$104,152 | \$103,011 | \$108,992



# LAND AVAILABLE

Highway 364 & Highway 141 | Maryland Heights, Missouri 63146 63.96 acres | Call for Details

#### **PROPERTY DETAILS**

Prime Location: Situated at the intersection of Highway 364 and Highway 141, offering excellent visibility and accessibility

High Traffic Volume: Exposure to over 89,576 vehicles per day

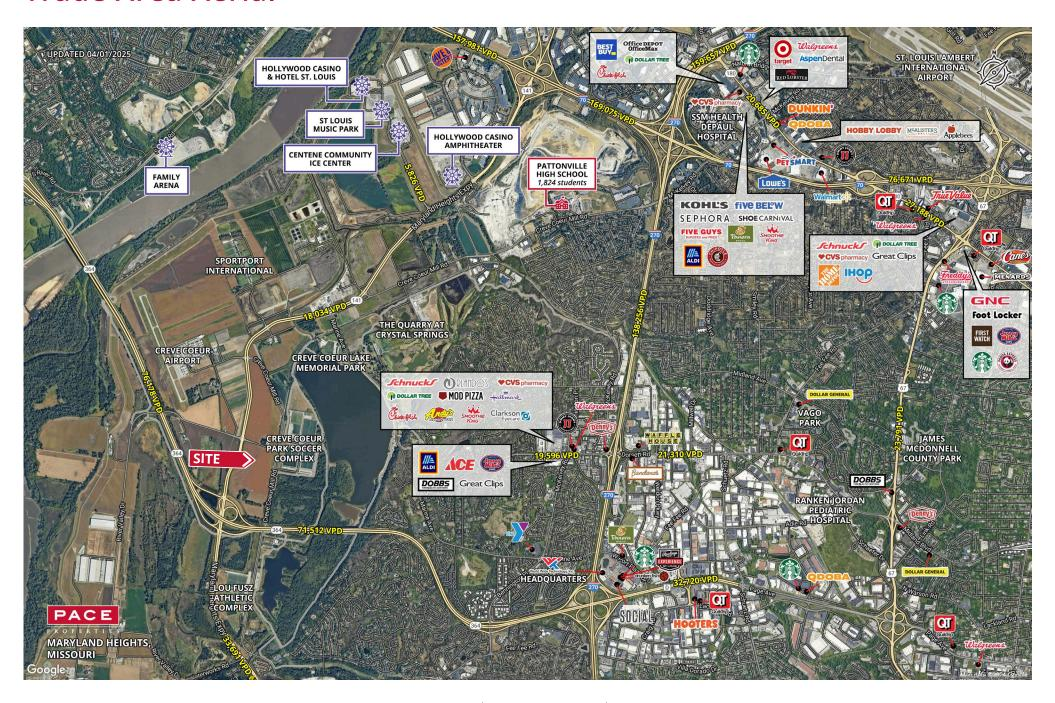
Versatile Development Opportunities: Ideal for commercial, retail, or mixed-use development, catering to a wide range of business needs

Thriving Community: Located in Maryland Heights, a vibrant area with a strong daytime population and high median household income

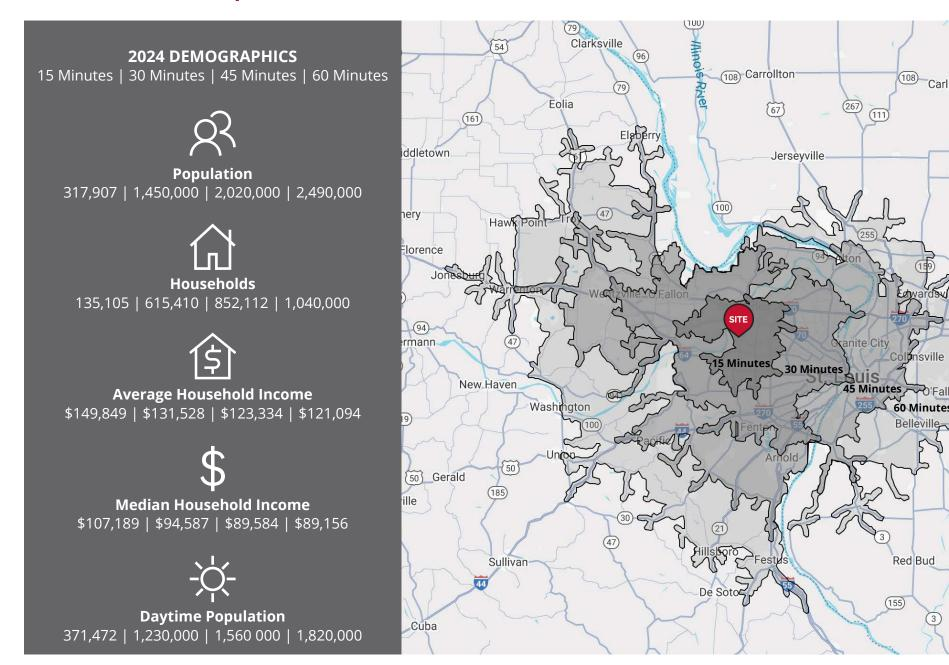
Carl Day, CCIM 314.785.7624 cday@paceproperties.com

Patrick Willett 314.785.7631 pwillett@paceproperties.com

## **Trade Area Aerial**



# **Drive Time Map**



Carlinville

**60 Minutes** 

Red Bud

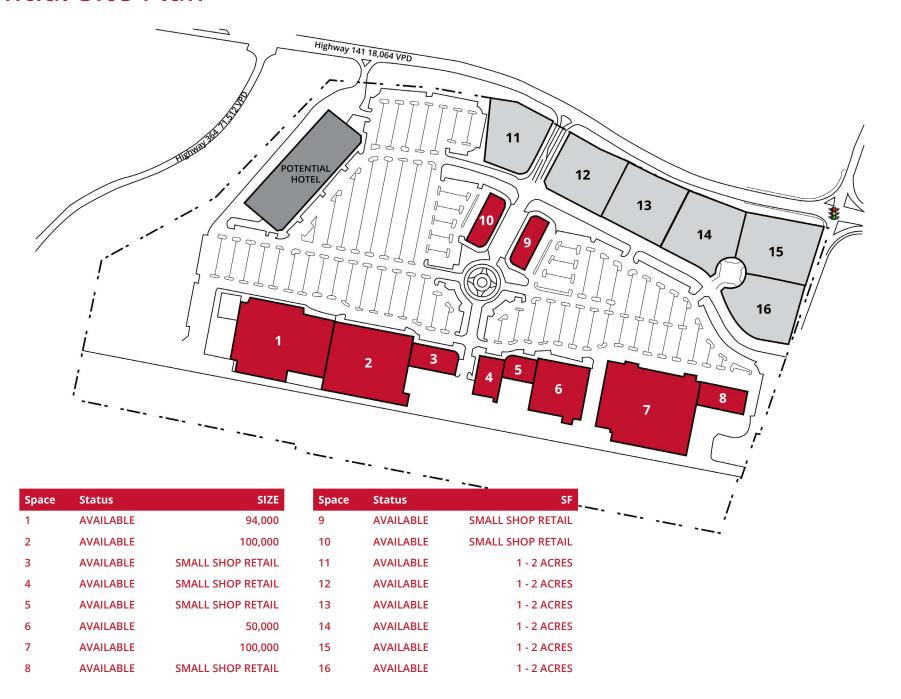
Mascoutah

Sparta

Steele

Gillespie

# **Potential Site Plan**



# **Zoomed Aerial**

